
A Global Cryosphere Watch



Jeff Key¹ and Barry Goodison²

¹NOAA/NESDIS, Madison, Wisconsin USA ²World Meteorological Organization, Geneva, Switzerland





Tiksi Science Team Meeting, 18-20 September 2012, Saint Petersburg









The **cryosphere** collectively describes elements of the earth system containing **water in its frozen state** and includes:



snow cover, solid precipitation, sea ice, lake and river ice, glaciers, ice caps, ice sheets, ice shelves, permafrost and seasonally frozen ground.






The cryosphere is **global**, ~100 countries





The Cryosphere is Important

Changes in the cryosphere can have significant impacts on water supply, transportation, infrastructure, hunting, fisheries, recreation, and ecology.



Sea level rise threatens vital infrastructure.

Changes in sea-ice affect access to the polar oceans and resources, tourism, and security. Declining summer sea-ice affects ocean circulation and weather patterns.

Natural hazards such as icebergs, avalanches and glacier outburst floods create risks.

Permafrost thawing impacts infrastructure and is potentially a major source of methane, a greenhouse gas.



Changes in the cryosphere impact water supply, food production, freshwater ecosystems, hydropower production, and the risk of floods and droughts.

Retreating sea ice results in a loss of habitat for mammals such as polar bears and seals.











A Few Motivating Questions



- Climate: How exactly has the cryosphere been changing? (what, where, and how well we need to measure)
- Climate: What are the consequences of recent changes in the cryosphere? (feedbacks and interactions in physical, biological)
- Weather Prediction: Which snow and ice measurements are most needed to improve weather prediction? (requirements)
- Societal needs: What observations do we need to produce better forecasts of sea level rise?
- Societal needs, climate: How do changes in the cryosphere impact water supply, agriculture, transportation, infrastructure (permafrost), hazards, and health?

Global Cryosphere Watch (GCW)



A contribution to GEOSS

GCW is overseen by the WMO panel on Polar Observations, Research, and Services (EC-PORS), which has members from NOAA and NSF





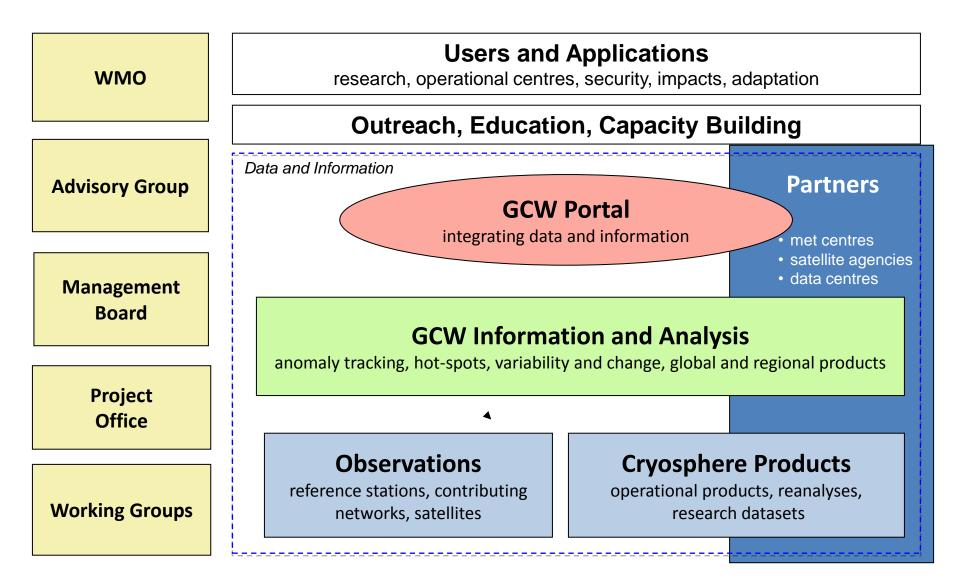
GCW MISSION

GCW will provide authoritative, clear, and useable data, information, and analyses on the past, current and future state of the cryosphere to meet the needs of WMO Members and partners in delivering services to users, the media, public, decision and policy makers.

GCW will include observations, monitoring, assessment, product development, prediction, and research.

GCW is not assuming the mandate of any of its partners/collaborators. Instead, GCW enables partners/collaborators to exercise their mandate effectively.

Organization: GCW Conceptual Framework



Feature Comparison

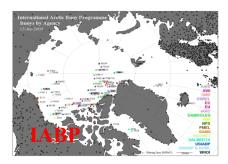
Feature	NSIDC	GCOS	GCW
Data archival and distribution			0
Web data portal			
Analysis			
Monitoring	0		
Product intercomparisons	0	0	
Integrated products	0		0
Assess observational			
requirements			
Assess user needs	0	0	
Measurement standards		0	
and best practices			
Observational network			
Observing system coordination			
and development			
Compilation of			
Terminology/Vocabulary			
Capacity development			
Definitely			

O Partially



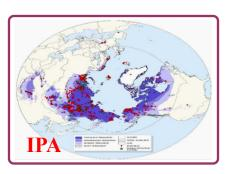
Challenge: Sustaining Networks

Sustaining and funding networks in remote harsh, cold environments and new networks established during IPY





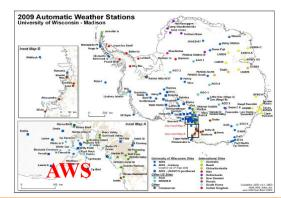






GTN-G





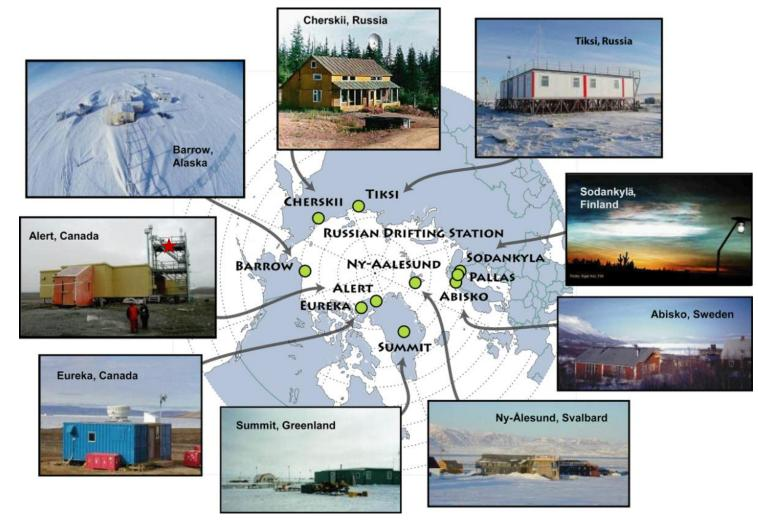
- Joint Programmes
- GAW
- WCRP
- Arctic HYCOS
- GCOS (GOOS, GTN-P, GTN-G)

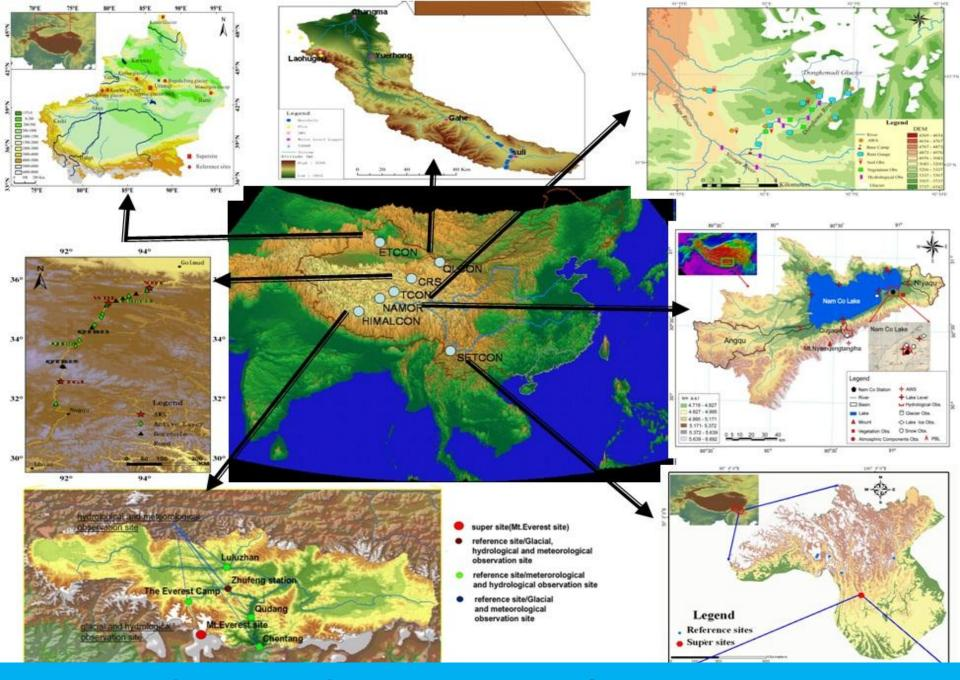




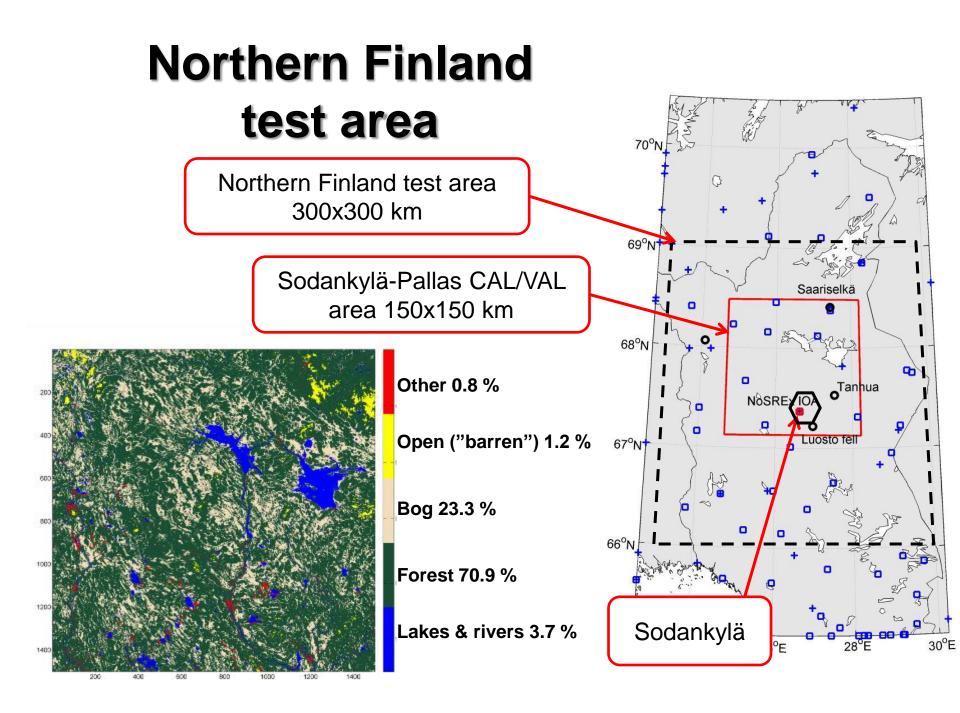
Challenge: Develop CryoNet

International Arctic Systems for Observing the Atmosphere and Surface (IASOAS): Consortium of sustained, ground-based international multi-disciplinary observatories.





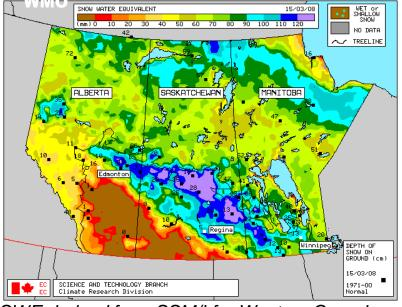
Re-designed HAC network, 7 supersites



SONNBLICK network: Sonnblick Observatory (projected) 1 000 automatic camera AWS * automatic camera (projected) rain gauge ablation stake discharge gauge ٠ Permafrost Monitoring Site 0 snow stake GST Logger snow pit GPR track snowdepth water temperature sensor

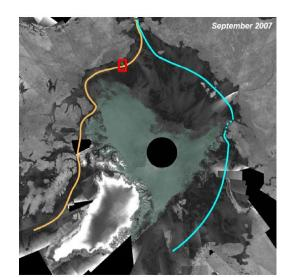
Concordia A French-Italian station, in the heart of Antarctica

Challenge: Product Selection

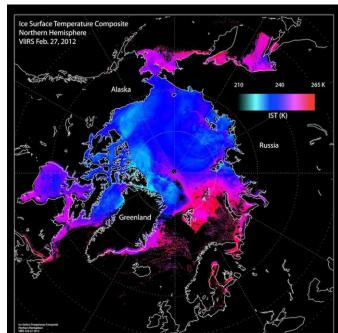


SWE derived from SSM/I for Western Canada

Envisat ASAR mosaic sea ice for September 2007



Ice surface temperature from NPP VIIRS

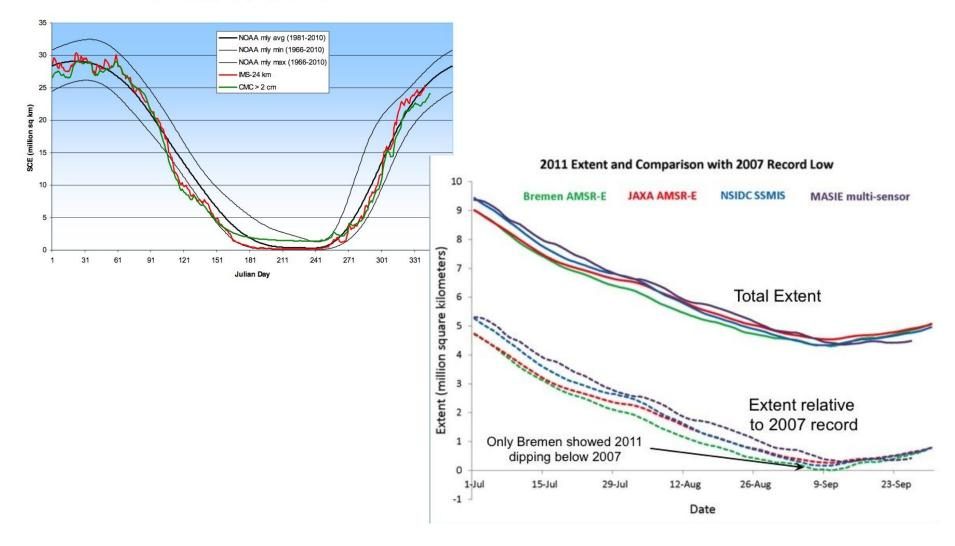


- Routine evaluation of products
- Robust algorithms for climate use
- Product intercomparisons
- Products meet user needs
- Sustainable product development and production
- Transfer from research to operations

Challenge: Product Selection, cont.

Product intercomparisons and error assessments are important.

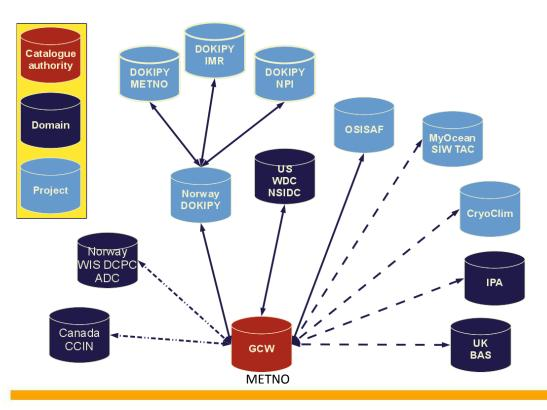
2011 Eurasian Snow Cover Extent





BRINGING USERS AND PROVIDERS TOGETHER ROLE of GCW WEB PORTAL

The GCW web portal will provide the ability to exchange cryosphere data, metadata, information and analyses among a distributed network of providers and users in support of informed decision-making.



Data quality, sharing and access are fundamental principles

- improve access to, and utilization of observations and products from WMO and other observing systems and from national and international data centres
- built using the principles developed for IPY2007-2008.
- facilitates the interaction between users and providers of the products







Definition and Organization

- GCW was approved as a WMO initiative in May 2011. It has a small budget. We are now in the implementation phase.
- The First GCW Implementation Meeting was held November 2011. Participants were from 17 countries and at least 18 agencies, institutions, and international bodies.
- The GCW organizational structure has been defined. Membership in an Advisory Group and a Management Board is now being considered.
- GCW is overseen by the WMO Executive Council expert panel on Polar Observations, Research, and Services (EC-PORS).
- GCW is a component of the WMO Integrated Global Observing System (WIGOS).



Status, cont.



Task Progress

- CryoNet: Surface measurement sites are being identified. Many have been "offered", e.g., Sodankylä, China, Sonnblick, IASOA(S)
- Site types are being defined (supersites, reference sites, observation sites)
- Inventories of satellite and surface products for GCW are being developed.
- The first CryoNet workshop will take place in November (Vienna). A Snow Watch Workshop is being planned
- Many **partnerships** have been confirmed.
- A **web portal** prototype has been developed. An information web site is under construction.
- The GCW Implementation Plan has been drafted and is under review.



Needs and Questions



- Surface Observations:
 - What types of cryosphere measurements are made at Tiksi? (Snow, ice, permafrost). Snow obs from 1977; permafrost recently added, …
 - What is planned? Will IASOA be adding more surface measurements?
 - What are the measurements methods and standards? Would Tiksi scientists be willing to contribute to assessing measurement standards and requirements?
- Data exchange: What is the data exchange policy for snow/ice obs?
- Satellite products: Which satellite products can help you?

